

COUNTY OF HENRICO, VIRGINIA

MONUMENT DESCRIPTION



NAME OF STATION:

10

SET MAY 1998

VERTICAL CONTROL

NAVD 88 (Feet): ELEV. = **262.6 NAVD 88 (Meters):** ELEV. = **80.04**

HORIZONTAL CONTROL

Horizontal Control Based On NAD 83 (93):

VA STATE PLANE COORDINATES (SOUTH ZONE):

NORTHING (FEET): 3740243.735 NORTHING (METERS): 1140028.571 EASTING (FEET): 11766123.897 EASTING (METERS): 3586321.737

GEOGRAPHIC COORDINATE SYSTEM:


LATITUDE (Y): 37 35 27.95823 LONGITUDE (X): 77 31 21.13922

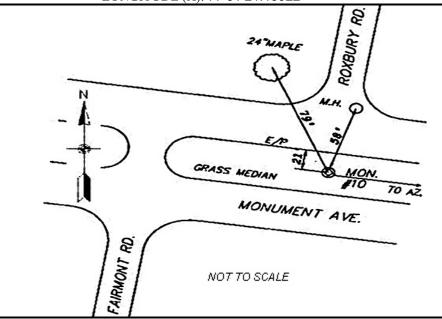
MONUMENT DESCRIPTION:

Station is a 2" Bronze Disk set in place in a 6" concrete monument inside a cast iron PVC sleeve 1.0' below ground due to landscaping.

To reach the station from the intersection of Monument Avenue and Horsepen Road, proceed east 0.55 miles along Monument Avenue to the station in the grass median.

Azimuth Mark Monument #10A







Established by: Timmons Group Dated: July 2004



COUNTY OF HENRICO, VIRGINIA

MONUMENT DESCRIPTION



NAME OF STATION:

10 A

SET JUNE 2000

VERTICAL CONTROL

NAVD 88 (Feet): ELEV. = **254.3 NAVD 88 (Meters):** ELEV. = **77.51**

HORIZONTAL CONTROL

Horizontal Control Based On NAD 83 (93):

VA STATE PLANE COORDINATES (SOUTH ZONE):

NORTHING (FEET): 3739624.211 NORTHING (METERS): 1139839.739 EASTING (FEET): 11766976.757 EASTING (METERS): 3586581.689


GEOGRAPHIC COORDINATE SYSTEM:

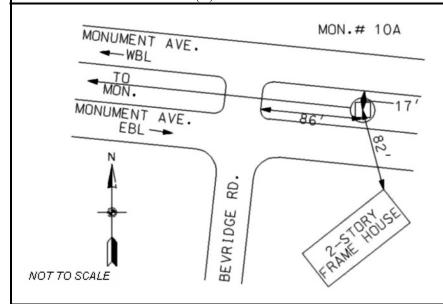
LATITUDE (Y): 37 35 21.74596 LONGITUDE (X): 77 31 10.62310

MONUMENT DESCRIPTION:

Station is a 2" Bronze Disk set in place in a 6" concrete monument.

To reach the station from the intersection of Monument avenue and Horsepen Road proceed east 0.75 miles along Monument Avenue to the station in the grass median. Station is set flush with ground.







Established by: Timmons Group Dated: July 2004