

COUNTY OF HENRICO, VIRGINIA

MONUMENT DESCRIPTION



NAME OF STATION:

17

SET MAY 1998

VERTICAL CONTROL

NAVD 88 (Feet): ELEV. = 161.5 **NAVD 88 (Meters):** ELEV. = 49.23

HORIZONTAL CONTROL

Horizontal Control Based On NAD 83 (93):

VA STATE PLANE COORDINATES (SOUTH ZONE):

NORTHING (FEET): 3715166.921 NORTHING (METERS): 1132385.142 EASTING (FEET): 11830193.611 EASTING (METERS): 3605850.225

GEOGRAPHIC COORDINATE SYSTEM:


LATITUDE (Y): 37 31 12.74390 LONGITUDE (X): 77 18 9.10020

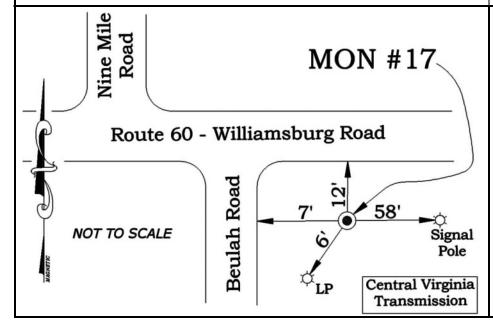
MONUMENT DESCRIPTION:

Station is a 2" Bronze Disk set in place in a 6" concrete monument

To reach the station from the intersection of Route 60 (Williamsburg Road) and Airport Drive, proceed east 1.5 miles along Route 60 to the station on the right in the grass. Station is set 0.1 foot below the grade.

Azimuth Mark is 17A







Established by: Timmons Group Dated: July 2004



COUNTY OF HENRICO, VIRGINIA

MONUMENT DESCRIPTION



NAME OF STATION: 17A

SET JUNE 2004

VERTICAL CONTROL

NAVD 88 (Feet): ELEV. = 159.0 **NAVD 88 (Meters):** ELEV. = 48.46

HORIZONTAL CONTROL

Horizontal Control Based On NAD 83 (93):

VA STATE PLANE COORDINATES (SOUTH ZONE):

NORTHING (FEET): 3713969.654 NORTHING (METERS): 1132020.215 EASTING (FEET): 11829988.282 EASTING (METERS): 3605787.640

GEOGRAPHIC COORDINATE SYSTEM:


LATITUDE (Y): 37 31 00.93315 LONGITUDE (X): 77 18 11.83716

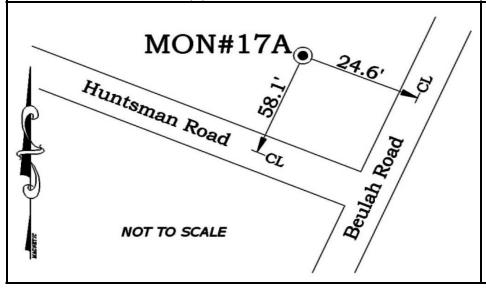
MONUMENT DESCRIPTION:

Station is a 2" Bronze Disk set in place in a 6" concrete monument.

To reach the station from the intersection of Route 60 and Beulah Road, go south on Beulah Road 0.25 mile to the station on the right.

Monument is 0.10' below ground level and is exposed.







Established by: Timmons Group Dated: July 2004