

COUNTY OF HENRICO, VIRGINIA

MONUMENT DESCRIPTION



NAME OF STATION:

66

SET MAY 1998

VERTICAL CONTROL

NAVD 88 (Feet): ELEV. = 161.2 NAVD 88 (Meters): ELEV. = 49.13

HORIZONTAL CONTROL

Horizontal Control Based On NAD 83 (93):

VA STATE PLANE COORDINATES (SOUTH ZONE):

NORTHING (FEET): 3701611.592 NORTHING (METERS): 1128253.470 EASTING (FEET): 11803377.033 EASTING (METERS): 3597676.515

GEOGRAPHIC COORDINATE SYSTEM:


LATITUDE (Y): 37 29 1.96359 LONGITUDE (X): 77 23 43.92294

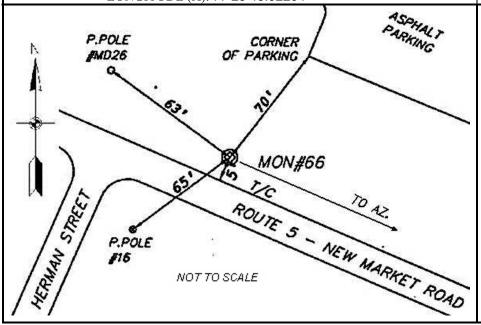
MONUMENT DESCRIPTION:

Station is a 2" Bronze Disk set in place in a 6" concrete monument.

To reach the station from the intersection of Midview Road and Route 5 (New Market Road), proceed east 0.15 mile along New Market Road to the station on the left in the grass. Station is set 0.1 foot below the grade.

Azimuth Mark Monument #66A







Established by: Timmons Group Dated: July 2004



COUNTY OF HENRICO, VIRGINIA

MONUMENT DESCRIPTION



NAME OF STATION:

66 A

SET JUNE 2000

VERTICAL CONTROL

NAVD 88 (Feet): ELEV. = 152.1 **NAVD 88 (Meters):** ELEV. = 46.36

HORIZONTAL CONTROL

Horizontal Control Based On NAD 83 (93):

VA STATE PLANE COORDINATES (SOUTH ZONE):

NORTHING (FEET): 3700338.082 NORTHING (METERS): 1127865.303 EASTING (FEET): 11804181.734 EASTING (METERS): 3597921.789


GEOGRAPHIC COORDINATE SYSTEM:

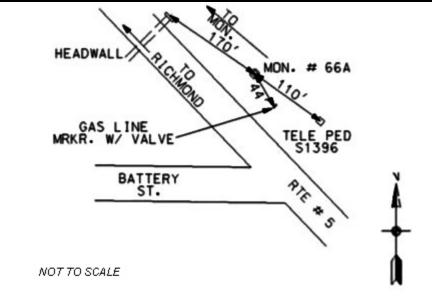
LATITUDE (Y): 37 28 49.27990 LONGITUDE (X): 77 23 34.12493

MONUMENT DESCRIPTION:

Station is a 2" Bronze Disk set in place in a 6" concrete monument.

To reach the station from the intersection of Midview Road and Route 5 (New Market Road), proceed east 0.4 miles along New Market Road to the station on the left in the grass. Station is set 0.1 feet below the grade.







Established by: Timmons Group Dated: July 2004