

COUNTY OF HENRICO, VIRGINIA

MONUMENT DESCRIPTION



NAME OF STATION:

67

SET MAY 1998

VERTICAL CONTROL

NAVD 88 (Feet): ELEV. = 152.9 **NAVD 88 (Meters):** ELEV. = 46.60

HORIZONTAL CONTROL

Horizontal Control Based On NAD 83 (93):

VA STATE PLANE COORDINATES (SOUTH ZONE):

NORTHING (FEET): 3706393.663 NORTHING (METERS): 1129711.048 EASTING (FEET): 11800453.377 EASTING (METERS): 3596785.383

GEOGRAPHIC COORDINATE SYSTEM:


LATITUDE (Y): 37 29 49.57793 LONGITUDE (X): 77 24 19.50670

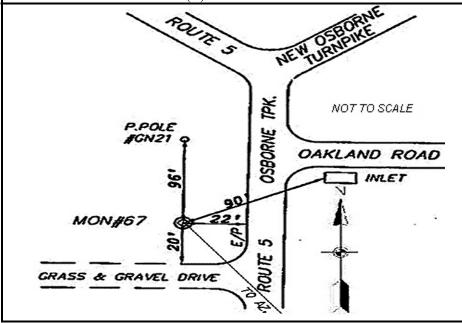
MONUMENT DESCRIPTION:

Station is a 2" Bronze Disk set in place in a 6" concrete monument.

To reach the station from the intersection of Route 5 (Osborne Turnpike) and New Osborne Turnpike, proceed south 0.1 mile along Route 5 to the station on the right in the grass. Station is set flush with the ground.

Azimuth Mark Monument #67A







Established by: Timmons Group Dated: July 2004



COUNTY OF HENRICO, VIRGINIA

MONUMENT DESCRIPTION



NAME OF STATION:

67 A

SET JUNE 2000

VERTICAL CONTROL

NAVD 88 (Feet): ELEV. = 151.2 **NAVD 88 (Meters):** ELEV. = 46.09

HORIZONTAL CONTROL

Horizontal Control Based On NAD 83 (93):

VA STATE PLANE COORDINATES (SOUTH ZONE):

NORTHING (FEET): 3705202.117 NORTHING (METERS): 1129347.864 EASTING (FEET): 11800734.029 EASTING (METERS): 3596870.926


GEOGRAPHIC COORDINATE SYSTEM:

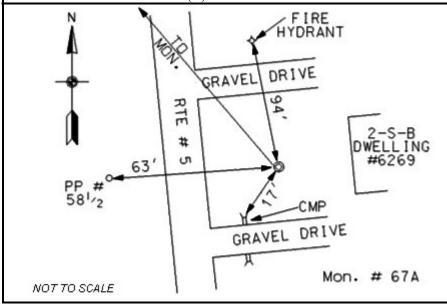
LATITUDE (Y): 37 29 37.76560 LONGITUDE (X): 77 24 16.19583

MONUMENT DESCRIPTION:

Station is a 2" Bronze Disk set in place in a 6" concrete monument.

To reach the station from the intersection of Route 5 (Osborne Turnpike) and New Osborne Turnpike, proceed south 0.4 mile along Route 5 to the station on the left in the grass. Station is set flush with the ground.







Established by: Timmons Group Dated: July 2004