

COUNTY OF HENRICO, VIRGINIA

MONUMENT DESCRIPTION



NAME OF STATION:

91

SET MAY 1998

VERTICAL CONTROL

NAVD 88 (Feet): ELEV. = 135.9 NAVD 88 (Meters): ELEV. = 41.42

HORIZONTAL CONTROL

Horizontal Control Based On NAD 83 (93):

VA STATE PLANE COORDINATES (SOUTH ZONE):

NORTHING (FEET): 3771413.116 NORTHING (METERS): 1149529.017 EASTING (FEET): 11783738.926 EASTING (METERS): 3591690.808

GEOGRAPHIC COORDINATE SYSTEM:


LATITUDE (Y): 37 40 34.24537 LONGITUDE (X): 77 27 38.02494

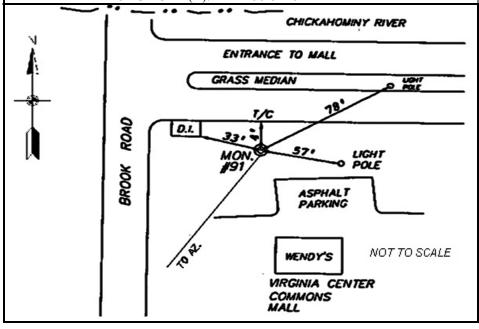
MONUMENT DESCRIPTION:

Station is a 2" Bronze Disk set in place in a 6" concrete monument.

To reach the station from the intersection of Chickahominy River and Brook Road, proceed south 0.3 mile along Brook Road to the station on the left on the grass south of the mall entrance. Station is set flush with the ground.

Azimuth Mark Monument #91A







Established by: Timmons Group Dated: July 2004



COUNTY OF HENRICO, VIRGINIA

MONUMENT DESCRIPTION



NAME OF STATION:

91A

SET JUNE 2000

VERTICAL CONTROL

NAVD 88 (Feet): ELEV. = 146.8 **NAVD 88 (Meters):** ELEV. = 44.74

HORIZONTAL CONTROL

Horizontal Control Based On NAD 83 (93):

VA STATE PLANE COORDINATES (SOUTH ZONE):

NORTHING (FEET): 3770589.786 NORTHING (METERS): 1149278.065 EASTING (FEET): 11783562.430 EASTING (METERS): 3591637.012


GEOGRAPHIC COORDINATE SYSTEM:

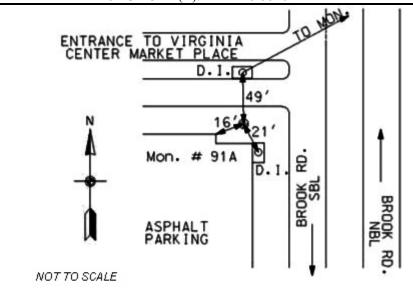
LATITUDE (Y): 37 40 26.12506 LONGITUDE (X): 77 27 40.33291

MONUMENT DESCRIPTION:

Station is a 2" Bronze Disk set in place in a 6" concrete monument.

To reach the station from the intersection of Chickahominy River and Brook Road, proceed south 0.45 mile along Brook Road to the station on the right on the grass, south of the Virginia Center market Place entrance. Station is set flush with the ground.







Established by: Timmons Group Dated: July 2004