

# **COUNTY OF HENRICO, VIRGINIA**

# MONUMENT DESCRIPTION



NAME OF STATION:

111

**SET MAY 1998** 

### VERTICAL CONTROL

NAVD 88 (Feet): ELEV. = 168.7 NAVD 88 (Meters): ELEV. = 51.42

### HORIZONTAL CONTROL

Horizontal Control Based On NAD 83 (93):

## VA STATE PLANE COORDINATES (SOUTH ZONE):

NORTHING (FEET): 3731225.548 NORTHING (METERS): 1137279.822 EASTING (FEET): 11750308.832 EASTING (METERS): 3581501.295

#### GEOGRAPHIC COORDINATE SYSTEM:


LATITUDE (Y): 37 34 0.37416 LONGITUDE (X): 77 34 38.72414

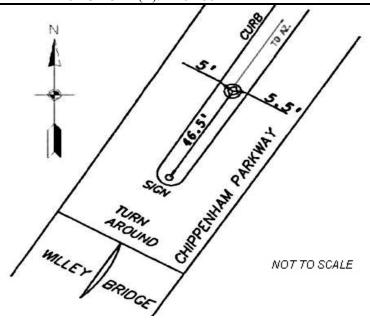
### **MONUMENT DESCRIPTION:**

Station is a 2" Bronze Disk set in place in a 6" concrete monument.

To reach the station from the intersection of Parham Road and River Road, proceed south along Chippenham Parkway to Willey Bridge. The station lies in the grass median before the bridge. Station is set flush with the ground.

Azimuth Mark Monument #111A







Established by: Timmons Group Dated: July 2004



# **COUNTY OF HENRICO, VIRGINIA**

# MONUMENT DESCRIPTION



NAME OF STATION:

111A

**SET JUNE 2000** 

## VERTICAL CONTROL

NAVD 88 (Feet): ELEV. = 228.4 NAVD 88 (Meters): ELEV. = 69.62

### HORIZONTAL CONTROL

Horizontal Control Based On NAD 83 (93):

# VA STATE PLANE COORDINATES (SOUTH ZONE):

NORTHING (FEET): 3732554.851 NORTHING (METERS): 1137684.994 EASTING (FEET): 11750293.068 EASTING (METERS): 3581496.490


#### GEOGRAPHIC COORDINATE SYSTEM:

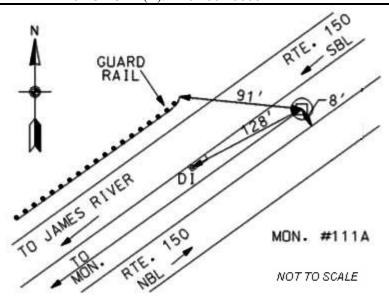
LATITUDE (Y): 37 34 13.51780 LONGITUDE (X): 77 34 38.75858

### **MONUMENT DESCRIPTION:**

Station is a 2" Bronze Disk set in place in a 6" concrete monument.

From the intersection of Parham Road and River Road, go 200 feet south on Parham Road from the River Road bridge to the station in the grass median. Station is set flush with the ground.







Established by: Timmons Group Dated: July 2004