

COUNTY OF HENRICO, VIRGINIA

MONUMENT DESCRIPTION



NAME OF STATION:

116

SET MAY 1998

VERTICAL CONTROL

NAVD 88 (Feet): ELEV. = **271.7 NAVD 88 (Meters):** ELEV. = **82.81**

HORIZONTAL CONTROL

Horizontal Control Based On NAD 83 (93):

VA STATE PLANE COORDINATES (SOUTH ZONE):

NORTHING (FEET): 3758720.690 NORTHING (METERS): 1145660.358 EASTING (FEET): 11755134.845 EASTING (METERS): 3582972.267

GEOGRAPHIC COORDINATE SYSTEM:

LATITUDE (Y): 37 38 31.73079 LONGITUDE (X): 77 33 35.38311

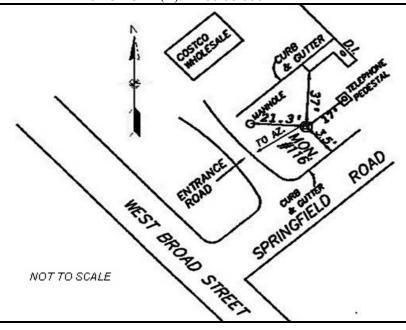
MONUMENT DESCRIPTION:

Station is a 2" Bronze Disk set in place in a 6" concrete monument.

From the intersection of West Broad Street and Springfield Road, proceed north 400 feet on Springfield Road to the station on the left in the grass. Station is set flush with the ground.

Azimuth Mark Monument #116A







Established by: Timmons Group Dated: July 2004



COUNTY OF HENRICO, VIRGINIA

MONUMENT DESCRIPTION



NAME OF STATION:

116A

SET JUNE 2000

VERTICAL CONTROL

NAVD 88 (Feet): ELEV. = 268.7 NAVD 88 (Meters): ELEV. = 81.90

HORIZONTAL CONTROL

Horizontal Control Based On NAD 83 (93):

VA STATE PLANE COORDINATES (SOUTH ZONE):

NORTHING (FEET): 3758364.737 NORTHING (METERS): 1145551.863 EASTING (FEET): 11754762.618 EASTING (METERS): 3582858.812


GEOGRAPHIC COORDINATE SYSTEM:

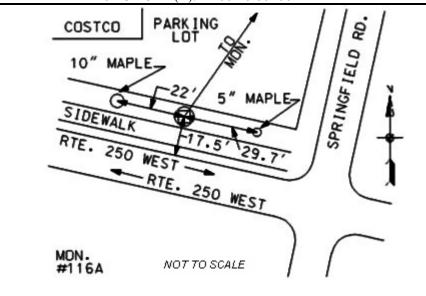
LATITUDE (Y): 37 38 28.24837 LONGITUDE (X): 77 33 40.05490

MONUMENT DESCRIPTION:

Station is a 2" Bronze Disk set in place in a 6" concrete monument.

From the intersection of West Broad Street (Rte. 250) and Springfield Road, proceed west 220 feet on West Broad Street to the station on the right in the grass. Station is set flush with the ground.







Established by: Timmons Group Dated: July 2004