#### Route 5 Corridor/Marion Hill Study





Supervisor Tyrone E. Nelson

### Agenda

- Project overview and purpose
- Purpose of meeting
- Planning background
- Vision, goals, and objectives
- Public comments to date
- Small group discussions and reporting

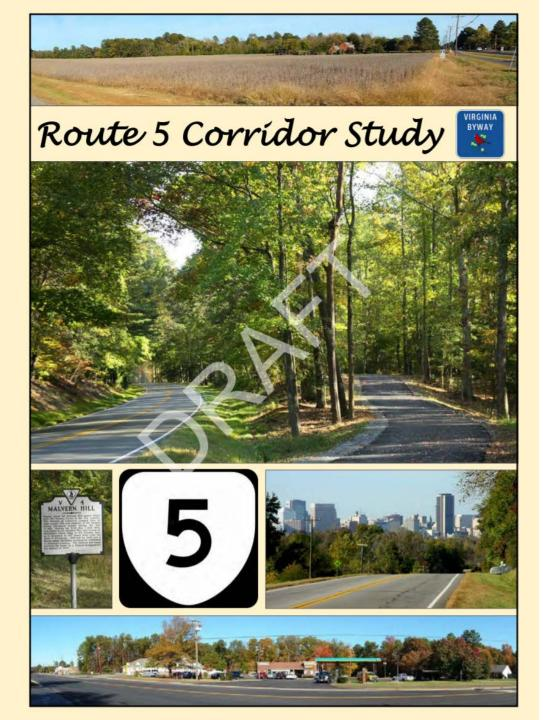
## **Project Overview and Purpose**

- Board of Supervisors direction: March 14, 2017
- Prompted by...
  - Development activity
  - Concerns about preservation of the corridor
- In line with comprehensive plan implementation
- Timely zoning ordinance update process
- **Purpose of study**: Explore policies and tools to manage change within the framework of the comprehensive plan

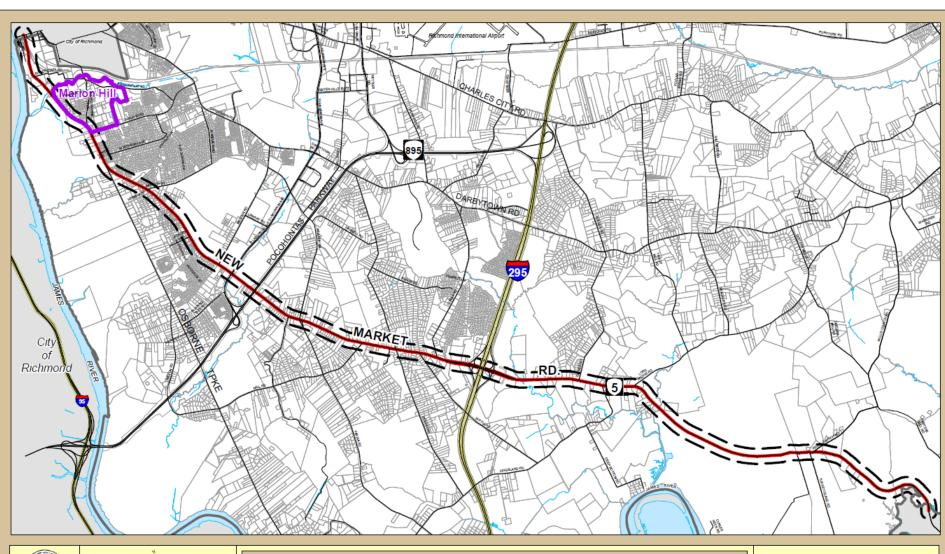
## **Purpose of Meeting**

Highlight work to date

 Get ideas that can be translated into vision, goal, objective, and strategy language



## **Route 5 Study Area**





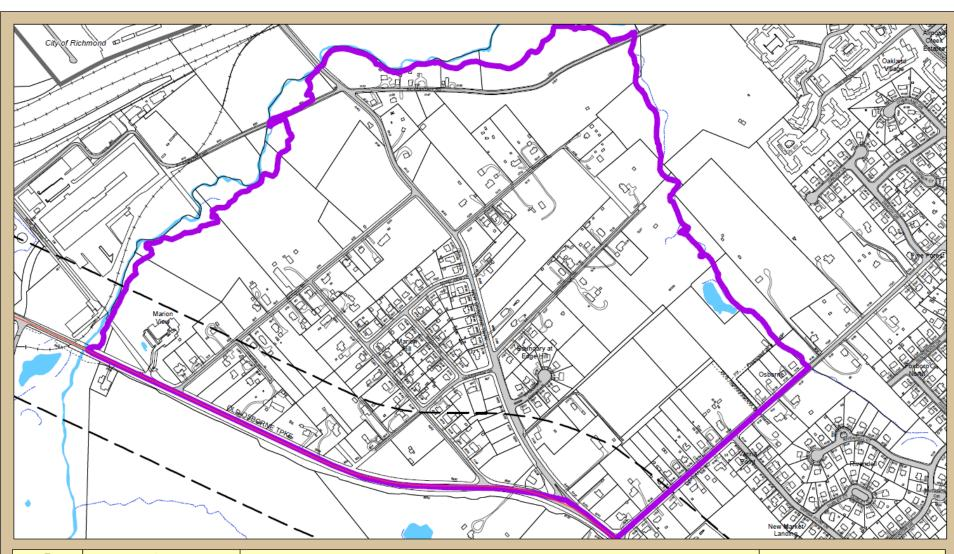






Study Area
Route 5 Corridor


## **Marion Hill Study Area**











## **Planning Background**

- Comprehensive Plan
- Zoning Ordinance
- Other Studies
  - Conserving Richmond Battlefields National Parks Service; 1990
  - Protection Techniques for Scenic Byways National Trust for Historic Preservation; 1990
  - Route 5: A Virginia Byway Lower James River Association; 1990
  - Historic Resources Along the Route 5 Byway Corridor and Strategies to Protect Them – Henrico County Historic Preservation Advisory Committee; 1992
  - Virginia Route 5 Byway Corridor Study Virginia Department of Historic Resources; 1992
  - Route 5 Corridor Study Kimley-Horn and Associates; 2011
  - Route 5 Corridor Study Virginia Dept of Transportation 1991
  - Route 5 Capital to Capital Bikeway Feasibility Study VDOT 1999

#### **Issues and Opportunities**

- Historic context
- Varied development patterns
- Existing neighborhoods
- Established nodes
- Architectural character
- Significant views
- Commercially zoned parcels

- Large tracts vulnerable to development
- Privately owned land zoned by-right
- Capital Trail
- Future of widening of Route 5

#### **Policy Framework**

- Vision
- Goals
- Objectives
- Strategies
  - Tools

#### Vision

**Vision**: The vision statement is the highest level expression of a community's future. The vision reflects the community's values, especially as values relate to physical and quality of life conditions.

**EXAMPLE**: An active, vibrant community where people feel safe and welcomed.

#### Goals

**Goal**: A goal describes a desired community outcome expressed in simple terms.

**EXAMPLE**: A walkable community.

## **Objectives**

**Objective**: An objective describes a more specific indication of the outcome (goal) and is used to organize more detailed recommendations (actions).

EXAMPLE: Provide safe and accessible pedestrian and bike connections between the established trails with opportunities to connect to recreation areas, schools, and civic spaces.

#### Strategies

**Strategy**: a plan of action or policy designed to achieve a major or overall goal (programs, initiatives, projects, investments, etc.)

#### **EXAMPLE**:

- Complete links and improvements to sidewalks and trails in targeted areas identified in the plan
- Install appropriate lighting along trails
- Install safety features to protect people walking and riding bikes from collision with automobiles

#### **Examples of Tools**

- Zoning ordinance amendments
  - Overlay district
- Design guidelines
- Incentives
  - Cluster development
- Capital improvements

#### **Public Comments**



Capital Trail (35)
Character of Area (160)
Land Use (99)
Planning Process (11)
Transportation (129)
Miscellaneous (34)

#### Source

- On-line survey (on-going)— 59 completed
- Open House Exit Survey (June 8, 2017) 41 completed surveys (41%)

#### Our Request to You:

 Work as a group to provide ideas that can be turned into vision, goal, objective, and strategy language.

#### **Ground Rules**

- Don't dominate the time
- Encourage all to speak
- Speak one at a time and only to the group
- Focus on the question stay out of the weeds
- When in doubt write it down

#### **Group Exercises**

Designate a spokesperson Designate a recorder

#### **Group Exercises**

# Designate a spokesperson Designate a recorder Complete Exercise:

- 1. What are the important issues facing the corridor?
- 2. What would you do about it?
- 3. Provide examples of key issues on the map provided

#### **Group Exercises**

# Designate a spokesperson Designate a recorder Complete Exercise:

- 1. What are the important issues facing the corridor?
- 2. What would you do about it?
- 3. Provide examples of key issues on the map provided

#### Reports on the top issues in your group

#### **Next Steps**

- Edit draft report as needed
- Develop recommendations
- Second community workshop to present recommendations
- Review by Planning Commission public hearing
- Review by Board of Supervisors public hearing
- Incorporate into zoning update